

STAGE 5

Follow the Breeze...


to Banks Road, Ocean Grove







STAGE 5



NEW LAND RELEASE



KINGSTONCOAST.COM

Follow us 👔 🎯





For sales enquiries contact Ocean Grove Real Estate on 03 5255 0800

THIS PLAN IS NOT TO SCALE. ALTHOUGH EVERY EFFORT HAS BEEN MADE TO ACCURATELY REPRESENT PLANS, THIS ILLUSTRATION IS SUBJECT TO CHANGE BY THE DEVELOPER AND/OR STATUTORY AUTHORITIES. THE INFORMATION INCLUDING IMAGES AND DESCRIPTIONS CONTAINED IN THIS PLAN ARE ILLUSTRATIVE OR INDICATIVE ONLY AND AS SUCH SHOULD NOT BE RELIED UPON. PLEASE REFER TO THE PLAN OF SUBDIVISION AND STATUTORY DOCUMENTS FOR FURTHER DETAILS.





#Indicates corner allotments
** Indicates lots subject to fill
^^ Unit site

*Pricelist and availability are subject to change, please contact the agency for the most up to date information

Lot No.	Street	Size (m2)	Width(m)	Price	Status
501	Wattleside Drive	476	14	\$509,900	Available
502	Wattleside Drive	476	14	\$509,900	Available
503	Wattleside Drive	476	14	\$509,900	Available
504	Wattleside Drive	544	16	N/A	N/A
505	Wattleside Drive	535	15.94	\$566,900	Available
#506	Gumdrop Drive	557	20.21	\$579,900	Available
507	Gumdrop Drive	448	16	\$499,900	Available
508	Gumdrop Drive	512	16	N/A	N/A
509	Gumdrop Drive	698	Irregular	\$647,900	Available
510	Gumdrop Drive	448	14	\$499,900	Available
#511	Ripview Drive	442	16	\$498,900	Available





#Indicates corner allotments
** Indicates lots subject to fill
^^ Unit site

*Pricelist and availability are subject to change, please contact the agency for the most up to date information

Lot No.	Street	Size (m2)	Width(m)	Price	Status
512	Wattleside Drive	420	14	\$479,900	Available
513	Wattleside Drive	420	14	\$479,900	Available
514	Wattleside Drive	480	16	\$512,900	Available
515	Wattleside Drive	420	14	\$479,900	Available
516	Wattleside Drive	375	12.5	\$445,900	Available
517	Wattleside Drive	375	12.5	\$445,900	Available
#518	Wattleside Drive	550	Irregular	\$574,900	Available
519	Gumdrop Drive	512	16	\$549,900	Available
#520	Gumdrop Drive	514	16.19	\$547,900	Available
521	Ripview Drive	545	Irregular	\$577,900	Available
522	Ripview Drive	666	Irregular	\$627,900	Available





#Indicates corner allotments
** Indicates lots subject to fill
^^ Unit site

*Pricelist and availability are subject to change, please contact the agency for the most up to date information

Lot No.	Street	Size (m2)	Width	Price	Status
523	Ripview Drive	532	14	\$564,900	Available
524	Ripview Drive	608	16	N/A	N/A
525	Ripview Drive	532	14	N/A	N/A
526	Ripview Drive	532	14	\$555,900	Available
527	Ripview Drive	480	15	\$514,900	Available
528	Ripview Drive	448	14	\$499,900	Available
529	Ripview Drive	400	12.5	\$462,900	Available
530	Ripview Drive	400	12.5	\$462,900	Available
531	Ripview Drive	448	14	\$499,900	Available
532	Ripview Drive	460	14	\$504,900	Available
533	Ripview Drive	501	14	\$529,900	Available





#Indicates corner allotments
** Indicates lots subject to fill
^^ Unit site

*Pricelist and availability are subject to change, please contact the agency for the most up to date information

Lot No.	Street	Size (m2)	Width	Price	Status
534	Ripview Drive	576	14	\$588,900	Available
535	Ripview Drive	693	Irregular	\$646,900	Available
536	Ripview Drive	834	Irregular	\$699,900	Available
537	Ripview Drive	1001	Irregular	\$769,900	Available
538	Coastal Boulevard	539	17	\$555,900	Available
539	Coastal Boulevard	840	20	\$692,900	Available
540	Coastal Boulevard	672	16	\$642,900	Available
541	Coastal Boulevard	630	15	\$609,900	Available
542	Coastal Boulevard	672	16	\$642,900	Available
543	Coastal Boulevard	476	14	\$509,900	Available
544	Coastal Boulevard	476	14	\$509,900	Available





#Indicates corner allotments
** Indicates lots subject to fill
^^ Unit site

*Pricelist and availability are subject to change, please contact the agency for the most up to date information

Lot No.	Street	Size (m2)	Width	Price	Status
545	Coastal Boulevard	476	14	\$509,900	Available
546	Coastal Boulevard	476	14	\$509,900	Available
^^547	Coastal Boulevard	680	20	N/A	N/A
548	Coastal Boulevard	544	16	\$564,900	Available
549	Coastal Boulevard	612	18	\$599,900	Available
550	Coastal Boulevard	476	14	\$509,900	Available
551	Coastal Boulevard	476	14	\$509,900	Available
552	Coastal Boulevard	544	16	\$564,900	Available
553	Coastal Boulevard	544	16	\$564,900	Available
554	Coastal Boulevard	476	14	\$509,900	Available
555	Coastal Boulevard	544	16	\$564,900	Available





#Indicates corner allotments
** Indicates lots subject to fill
^^ Unit site

*Pricelist and availability are subject to change, please contact the agency for the most up to date information

Lot No.	Street	Size (m2)	Width	Price	Status
556	Coastal Boulevard	558	16.41	\$585,900	Available
557	Coastal Boulevard	612	18	\$599,900	Available
#558	Oakdean Boulevard	546	18	\$564,900	Available
559	Oakdean Boulevard	554	16	\$569,900	Available
560	Oakdean Boulevard	615	16	\$599,900	Available
561	Oakdean Boulevard	526	16.44	\$551,900	Available
562	Oakdean Boulevard	526	16.44	\$551,900	Available
#563	Oakdean Boulevard	588	18.5	\$588,900	Available







MASTERPLAN





Follow the Breeze...

KINGSTONCOAST.COM

Follow us 👔 🎯





For sales enquiries contact Ocean Grove Real Estate on 03 5255 0800

ocean groue REAL ESTATE OCEANGROVEREALESTATE.COM.AU

PLAN OF SUBDIVISION PS 805404N EDITION 1 LOCATION OF LAND PARISH: BELLARINE TOWNSHIP: -SECTION: 18³ CROWN ALLOTMENT: 4 (PART) & 5 (PART) **CROWN PORTION: -**TITLE REFERENCE: C/T VOL FOL LAST PLAN REFERENCE: LOT F ON PS 805401U POSTAL ADDRESS: 230 COASTAL BOULEVARD (at time of subdivision) OCEAN GROVE, 3226 ZONE: 55 MGA94 CO-ORDINATES: E: 286 700 (of approx centre of land N: 5 763 740 in plan) VESTING OF ROADS AND/OR RESERVES **Notations IDENTIFIER** COUNCIL/BODY/PERSON Lot Nos 1-500 (both inclusive) and Lots A-G (both inclusive) have been omitted from this **ROAD R-1** City Of Greater Geelong Other Purpose of Plan To remove that part of Easement E-6 created on PS 805401U that lies within Road R-1 Coastal Boulevard on this plan via Section 6 (i)(k)(iii) of the Subdivision Act 1988. **Grounds for Removal NOTATIONS** By agreement. DEPTH LIMITATION DOES NOT APPLY See sheet 7 for Creation of Restrictions. SURVEY: This plan is based on survey in BP2759N STAGING: This is not a staged subdivision Planning Permit No. 1263-2011 This survey has been connected to permanent marks No(s). 20, 21, 140, 141, 166, 168 276, 284, 306 & 315 (Parish Of Bellarine) In Proclaimed Survey Area No. -& 241 Parish Of Paywit **EASEMENT INFORMATION** LEGEND: A - Appurtenant Easement E - Encumbering Easement R - Encumbering Easement (Road) Easement Width Purpose Origin Land Benefited/In Favour of Reference (Metres) SEE SHEET 2 FOR EASEMENT INFORMATION KINGSTON COAST STAGE 5 (63 LOTS) AREA OF STAGE - 4.567ha **ORIGINAL SHEET** SURVEYORS FILE REF: 300648SV00 SHEET 1 OF 7 10 Moorabool Street SIZE: A3 PO Box 4032 Geelong Vic 3220 Licensed Surveyor: Lyall Murray Timms T 61 3 5249 6888 Version: 15 spiire.com.au

PS 805404N

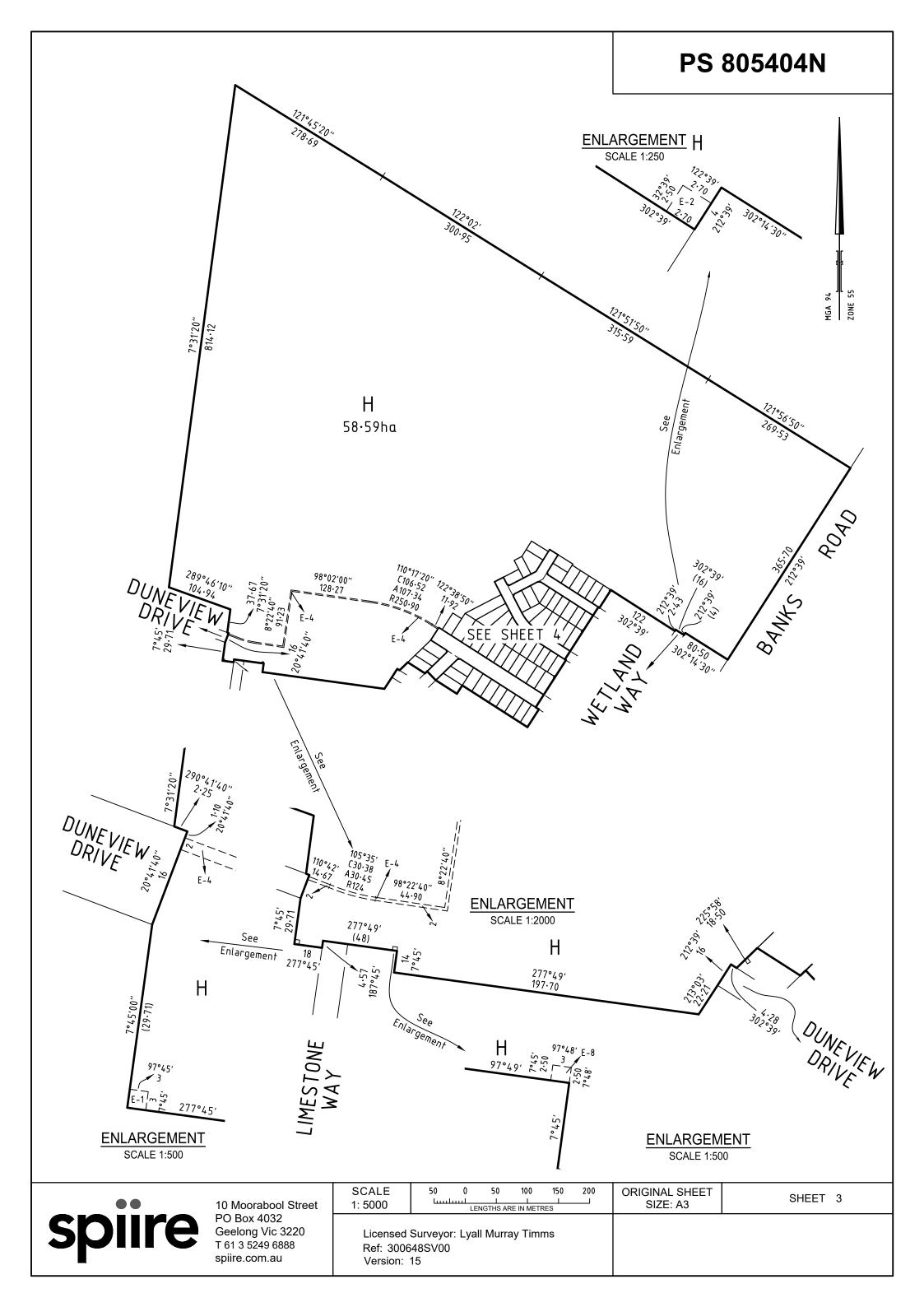
FASEME	IT.	INFO	RMA	MOIT
LAOLINILI	VI	$\Pi \Pi \Gamma \cup I$	T IVI	• I IC /IV

LEGEND: A	A - Appurtenant Easement E - E	Encumbering Ease	ment R - Encumbering Easement (Ro	
Easement	Purpose	Width	Origin	Land Benefited / In Favour of
Reference	·	(Metres)	-	
E-1	Drainage	3	PS 805383T	City of Greater Geelong
E-1	Pipelines or Ancillary Purposes	3	PS 805383T Section 136 of The Water Act 1989	Barwon Region Water Corporation
E-2	Pipelines or Ancillary Purposes	See Diag.	PS 721153D Section 136 of The Water Act 1989	Barwon Region Water Corporation
E-3	Drainage	2	PS 721153D	City of Greater Geelong
E-4	Supply of Gas As Set out in MCP No.AA1261	2	PS 721153D	Ausnet Gas Services Pty Ltd A.C.N. 086 015 036
E-5	Pipelines or Ancillary Purposes	2.50	PS 721157U Section 136 of The Water Act 1989	Barwon Region Water Corporation
E-6	Pipelines or Ancillary Purposes	3	PS 721157U Section 136 of the Water Act 1989	Barwon Region Water Corporation
E-6	Drainage	3	PS 721157U	City of Greater Geelong
E-7	Drainage	2	PS721157U	City of Greater Geelong
E-8	Pipelines or Ancillary Purposes	See Diag.	PS 805401U Section 136 of the Water Act 1989	Barwon Region Water Corporation
E-8	Drainage	See Diag.	PS 805401U	City of Greater Geelong
E-9	Drainage	2	This Plan	City of Greater Geelong
E-10	Pipelines or Ancillary Purposes	2.50	This Plan Section 136 of the Water Act 1989	Barwon Region Water Corporation
E-11	Drainage	3	This Plan	City of Greater Geelong
	Purposes		Section 136 of the Water Act 1989	
				ORIGINAL SHEET SHEET 2

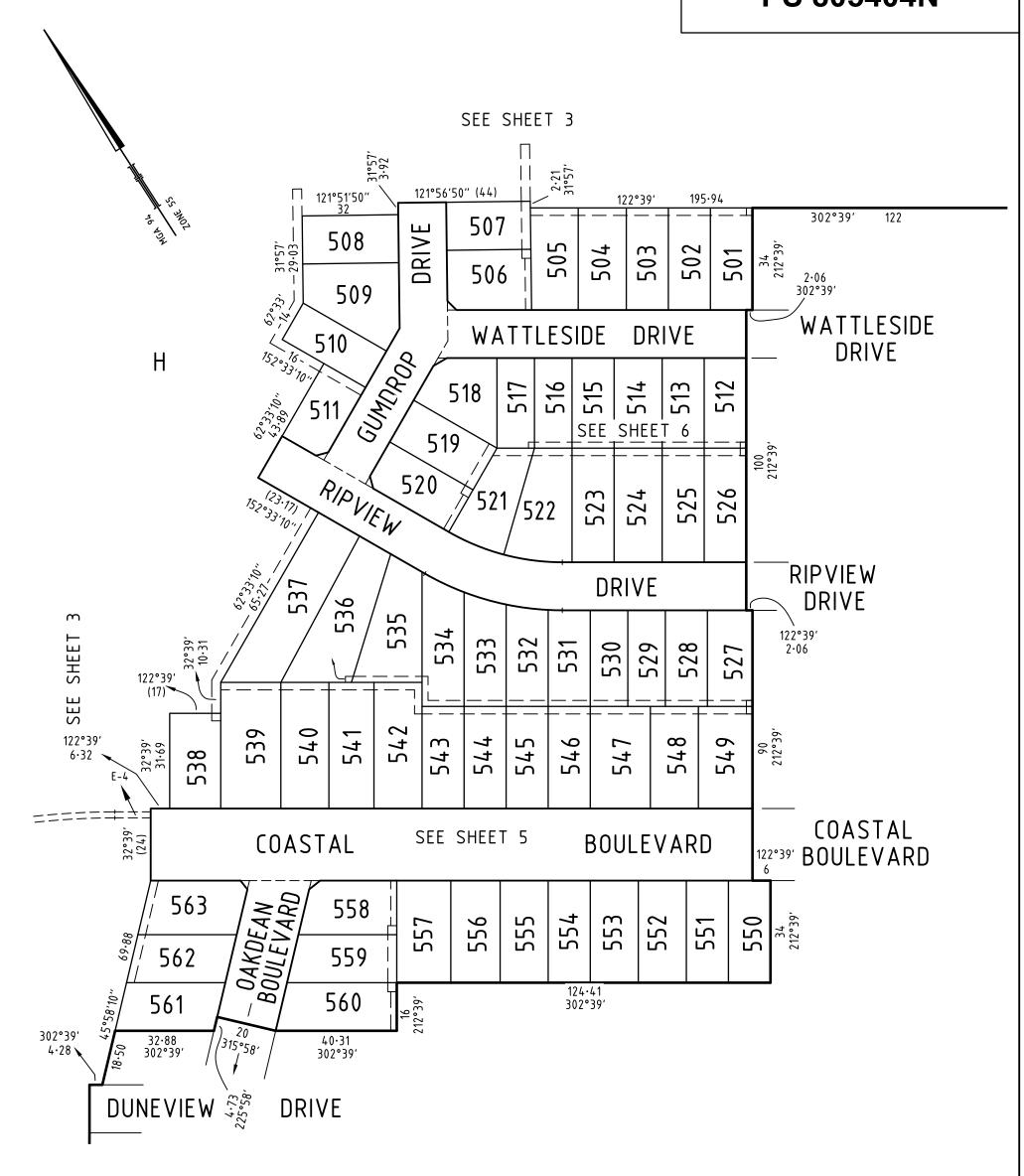


ORIGINAL SHEE SIZE: A3

Licensed Surveyor: Lyall Murray Timms Ref: 300648SV00 Version: 15



PS 805404N



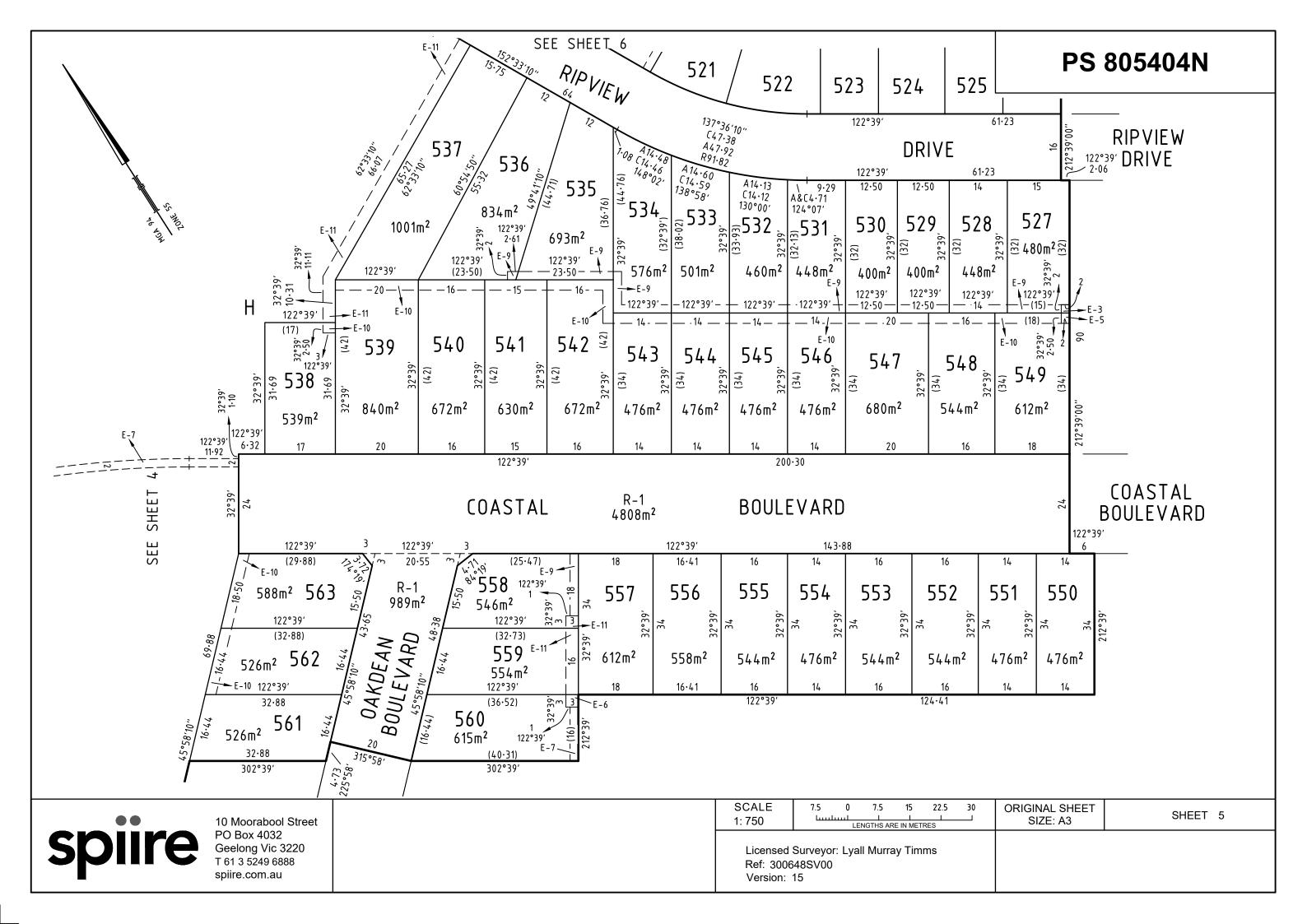
S	PII	ire

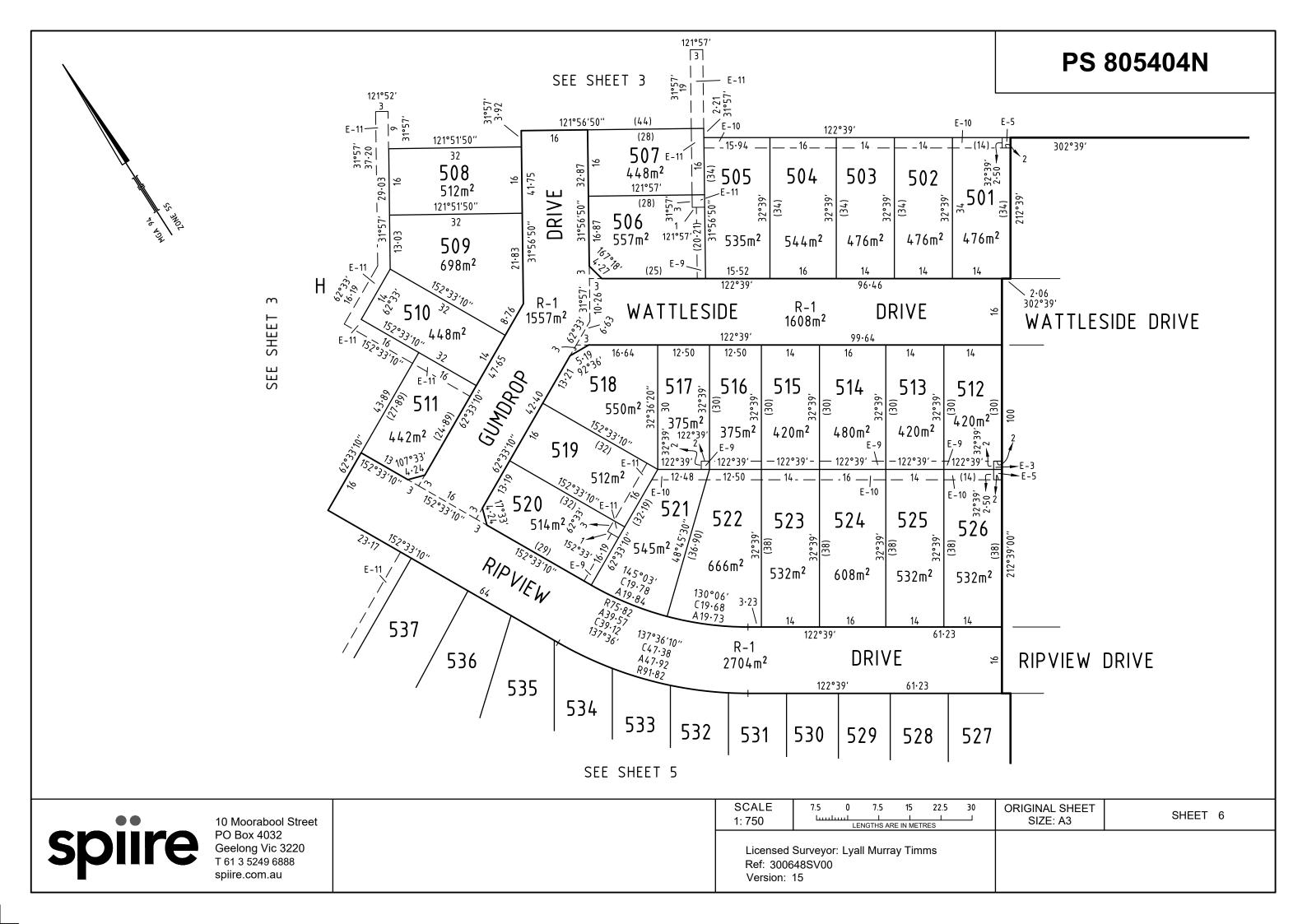
10 Moorabool Street PO Box 4032 Geelong Vic 3220 T 61 3 5249 6888 spiire.com.au SCALE 1: 1250 ORIGINAL SHEET SIZE: A3

SHEET 4

Licensed Surveyor: Lyall Murray Timms Ref: 300648SV00

Version: 15





PS 805404N

CREATION OF RESTRICTION No.1

The following Restriction is to be created on the registration of this plan in accordance with the Table below:

Condition	Burdened Land	Benefited Land
The burdened land cannot be used except in accordance with Restriction A1 in MCP AA7687	Lots 501 to 546 (all inclusive) and Lots 548 to 563 (all inclusive) on this plan	Lots 501 to 563 (all inclusive) on this plan.
The burdened land cannot be used except in accordance with Restriction A2 in MCP AA7687	Lots 501 to 515 (all inclusive), 518 to 538 (all inclusive), 540 to 546 (all inclusive) and Lots 548 to 563 (all inclusive) on this plan	Lots 501 to 563 (all inclusive) on this plan.
The burdened land cannot be used except in accordance with Restriction A3 in MCP AA7687	Lots 516 and 517 on this plan	Lots 501 to 563 (all inclusive) on this plan.
The burdened land cannot be used except in accordance with Restriction A4 in MCP AA7687	Lot 547 on this plan	Lots 501 to 563 (all inclusive) on this plan.
The burdened land cannot be used except in accordance with Restriction A5 in MCP AA7687	Lots 536, 537 and 539 on this plan	Lots 501 to 563 (all inclusive) on this plan.
The burdened land cannot be used except in accordance with Restriction A6 in MCP AA7687	Lots 501 to 563 (all inclusive) on this plan	Lots 501 to 563 (all inclusive) on this plan.
The burdened land cannot be used except in accordance with Restriction A7 in MCP AA7687	Lots 501 to 563 (all inclusive) on this plan	Lots 501 to 563 (all inclusive) on this plan.
The burdened land cannot be used except in accordance with Restriction A8 in MCP AA7687	Lots 501 to 515 (all inclusive), 518 to 538 (all inclusive), 540 to 546 (all inclusive) and Lots 548 to 563 (all inclusive) on this plan	Lots 501 to 563 (all inclusive) on this plan.
The burdened land cannot be used except in accordance with Restriction A9 in MCP AA7687	Lot 547 on this plan	Lots 501 to 563 (all Inclusive) on this plan.
The burdened land cannot be used except in accordance with Restriction A10 in MCP AA7687	Lots 516 and 517 on this plan	Lots 501 to 563 (all Inclusive) on this plan.
The burdened land cannot be used except in accordance with Restriction A11 in MCP AA7687	Lots 536, 537 and 539 on this plan	Lots 501 to 563 (all inclusive) on this plan.
The burdened land cannot be used except in accordance with Restriction A12 in MCP AA7687	Lots 506, 511, 518, 520, 558 and 563 on this plan	Lots 501 to 563 (all inclusive) on this plan.
The burdened land cannot be used except in accordance with Restriction A13 in MCP AA7687	Lots 509 and 518 on this plan	Lots 501 to 563 (all inclusive) on this plan.

CREATION OF RESTRICTION No. 2

Upon registration of this plan the following restriction is created:

Land to Benefit: Lots 501 to 563 (all inclusive) on this plan

Land to be Burdened: Lots 501 to 563 (all inclusive) on this plan.

Description of Restriction:

The registered proprietor or proprietors for the time being of a burdened lot must not:

1. Build or permit to be built any building(s) that does not provide 1.0 metre clear horizontal access along the full length of a minimum one side boundary of the lot, for the purpose of access to sewer.